

### Safe Routes to School by the Numbers: Using Data to Foster Walking and Biking to School

Michelle Lieberman, Technical Assistance Manager July 27, 2016



# Data already plays an important role in Safe Routes to School

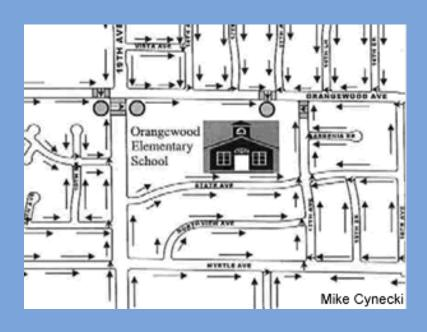




Photo courtesy Bri Welden on Flickr

### Technology is rapidly changing...







#### Resulting in changes to:

- how we collect, store, and analyze data
- how community members interact with data

### Creating opportunities to make data more accessible

### Key Ways to Use Data for Safe Routes to School

- Making the case for investment at all levels
- Prioritizing schools and neighborhoods
- Integrating Safe Routes to School in transportation and land use planning
- Planning and developing programs
- Evaluating programs



## Current Data Collection & Usage in Safe Routes to School

#### Typical data collection

- Student travel tallies
- Online and paper surveys
- Observations and audits
- Interviews
- Secondary data

## Current Data Collection & Usage in Safe Routes to School

#### Typical data collection

- Student travel tallies
- Online and paper surveys
- Observations and audits
- Interviews
- Secondary data

#### **Challenges**

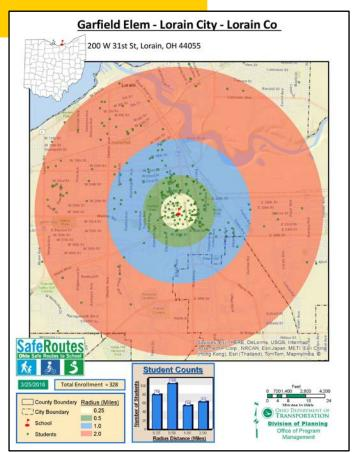
- Limited resources to collect data
- Minimal local data sharing opportunities
- National surveys often not representative at local level for kids walking and bicycling

### Roles and Strategies

- Government
- Research (universities, research centers, large organizations)
- Private sector
- Community organizations and community members

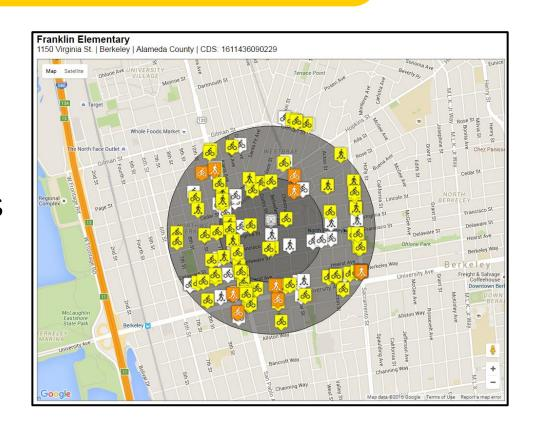
## Strategies & Strategies for Government

- Provide open data portal
- Assist with some level of processing and analysis
- Convert geography-based data into maps
- Engage Safe Routes to School in partners in decisions about future data collection



### Roles & Strategies for Research

- Continue to share findings
- Convert geographybased data into maps
- Act as a local data intermediary



### Roles & Strategies for Private Sector

 Expand partnerships with transportation, healthcare, other sectors to include Safe Routes to School

#### 2016 City & Neighborhood Ranking



The Big Apple is the financial capital of the US and home to Times Square and the Empire State Building. Find New York apartments.



San Francisco is famous for beauty, bridges, Victorian architecture, hilly landscape and diverse people. Find San Francisco apartments and San Francisco Real Estate.





## Roles & Strategies for Community Organizations and Members

- Assist with data collection
- Explore and use free and online tools



How to Access and Use Data: Tips for Safe Routes to School Practitioners



toto courtesy Bri Welden on Flickr

Safe Routes to School by the Numbers: Using Data to Foster Walking and Biking to School

The Safe Routes to School National Partnership has developed a report that explores the current and potential uses of data in walking and bicycling to school programs and initiatives. The report, Safe Routes to School by the Numbers: Using Data to Foster Walking and Biking to School, discusses why accessible and usable data is important to Safe Routes to School, which types of data must be gathered or accessed, strategies for using data, the roles of various groups in making data accessible, and ways to address challenges that may

Data has always played a key role in Safe Routes to School as the basis of one of the 6 E's – Evaluation. However, data offers much more. Data provides us with an assessment of what is really happening on the ground, ensures the understanding necessary to make informed decisions about policies, projects, and programs, and is crucial for strong funding proposals. This fact sheet provides an overview of how to access and use data for Safe Routes to School practitioners. It describes key ways to use data for Safe Routes to School, lists some current sources of helpful data, and highlights some accessible (free!) online tools that can be used by Safe Routes to School programs and practitioners.

#### Key Ways to Use Data to Plan, Support, and Implement Your Safe Routes to School Program

Data can be useful in all aspects of a Safe Routes to School initiative. Data can be used in the following key ways to plan, support, and implement your Safe Routes to School project or program:

- Making the Case for Investment in Safe Routes to School. Data contributes to informed
  decisions and provides support for strong funding proposals, allowing improved, evidence
  based demonstrations of the need for new walking and biking infrastructure or Safe Routes
  to School programs. With data, community members can better participate in the decision
  making process, understand the issues, advocate for desired outcomes, and hold decision
  makers accountable.
- Prioritizing Schools and Neighborhoods. When funding and capacity are limited, data can help suggest which infrastructure improvements should be made first and which schools prioritized for education and encouragement programs. Measures related to safety, equity, and program reach can help ensure resources are invested in places and strategies that will best address local priorities and students' and community member's needs.
- Planning and Developing Programs. Data helps identify necessary measures to support student safety and provide needed support along the route to school. Information about neighborhood conditions, such as level and location of crime, missing sidewalks, and other barriers allows programs to be tailored to address specific local contexts. Such data can inform "Suggested Routes to School" maps to ensure that suggested routes are convenient for families and world hazards.
- Evaluating Programs. Gathering baseline data and conducting follow up evaluations
  assists in analyzing the effectiveness of specific programs and projects. Such assessments
  make the case for continued support of effective programs, while identifying aspects that
  could be improved.

www.saferoutespartnership.org | Facebook.com/saferoutespartnership | Twitter @SafeRoutesNow

у

Routes to School Practitioners

data layers such as location of schools, neighborhood Walk Score, pedestrain road netweek, location of trainst super and statelos, pedestrain motor which some such seasons and state of the seasons some such as the season state of the seasons such as epecific community. The Privally Intervention Tool analyses communities suitag income and educational attainment data to crate maps of Vulnerable Population Footprins, 'intended to sidentify areas at risk of health disparties where efform singli have the greatest where efform singli have the greatest and the seasons are suitaged.

Counterpoint — This site provides a
free mobile app that enables community
members of all ages and abilities to
conduct raffic, bicycle, and pedestrian
counts. The interface is designed to be
very kid-friently and includes intuitive
stusula and sounds. App users can record
when a car, bus, or person bicycling or
walking passes by a specific location, and
then use summarized data in planning
efforts.

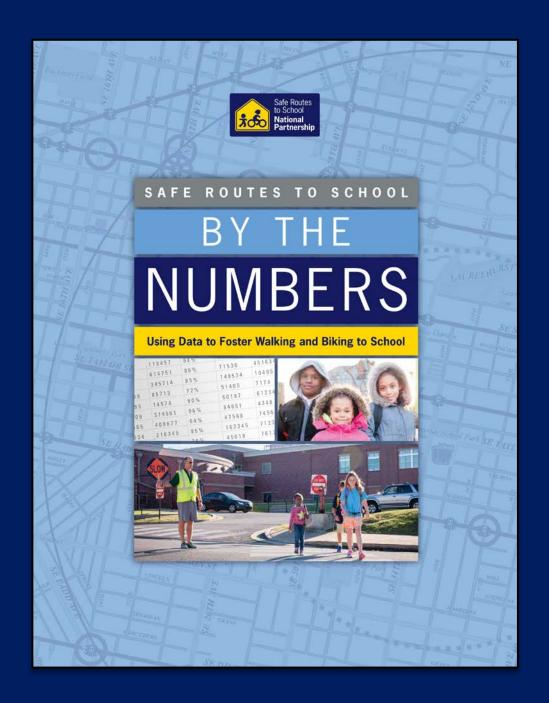
#### Conclusion

Solic Routes to school practitioners need data to make informed decisions, obtain funding, and persuade decisions makers to committee to strong Sale Routes to School programs. With new technologies and increased sharing of data by agencies and corganizations, data is becoming more and more under a data is becoming more and more under a school practition res on huma these new opportunities to innovatively use data to support stronger programs and sider and healther streets and communities.

This publication was made possible through a contract between the American Public Health Association and the Side Routes to School National Putriership, funded through cooperative agreement 10.880/T000131 between the Centers of Disease Control and Prevention and the American Public Health Association. The contracts of this publication are solely the responsibility of the authors and do not necessity represent the efficial views of the Centers for Disease Control and Prevention or the American Public Health

### Report + 2 factsheets

saferoutespartnership.org/resources/report/srts-numbers





### Contact

Michelle Lieberman, AICP, LEED AP
Technical Assistance Manager
michelle@saferoutespartnership.org